

# WX Ultrasonic WeatherStation<sup>®</sup> Instruments

AIRMAR's best-in-class solution for real-time, site-specific weather information

Delivering a Compact, Affordable Instrument for Harsh Weather Environments

#### Available Heater Models: 120WXH, 220WXH

The WXH models have been carefully designed with a sophisticated heating system, for operation in ice-prone areas both onshore and offshore.

Its compact size, robust construction, and no moving parts provide many years of reliable service despite the harsh weather conditions associated with many land and marine applications.

The WXH models are designed, developed and manufactured to meet a growing need for real-time, site specific weather information.



Actual Size

#### FEATURES

- Model 120WXH Measures apparent wind speed and angle, barometric pressure, air temperature and wind chill temperature
- Model 220WXH Includes all of the features of the 120WXH and, with the internal compass and GPS, true wind speed and direction can also be calculated
- UV stabilized, compact housing
- Automatic and user controlled heater operation



# **Product Models to Satisfy Multiple Weather Needs**





	120WXH	220WXH
	Apparent Wind Model	Apparent & True Wind Model
	Recommended for Stationary Applications	Recommended for Moving Vehicle Applications
Apparent wind speed and angle	$\checkmark$	1
True wind speed and direction		$\checkmark$
Barometric Pressure	1	$\checkmark$
Air temperature plus calculated wind chill	$\checkmark$	1
Heater	$\checkmark$	1
10 Hz GPS (Position, COG, SOG)		$\checkmark$
Three-axis solid-state compass with dynamic stabilization: Better than 1° static compass accuracy Best-in-class 2° dynamic compass accuracy		1
Three-axis accelerometer for pitch and roll		1
Three-axis rate gyros provide rate-of-turn data		$\checkmark$
Best-in-class pitch and roll accuracy		$\checkmark$
Output options include: NMEA 0183 (RS422) NMEA 0183 (RS232)	$\checkmark$	1



Now available on iTunes — OnSiteWX The innovative App for real-time weather data!

#### WeatherCaster<sup>™</sup> Software

#### **Developer Assistance**

- Enable/disable functionality
- Optimize communications bandwidth NMEA 0183 (RS232, RS422)
- Change sampling rate (output interval)

#### **Field Installation Assistance**

- Enable/disable functionality
- Sensor orientation
- Compass calibration
- Temperature offset
- Select specific device on a NMEA2000<sup>®</sup> network
- Alarms for wind speed and barometric pressure
- Altitude offset
- More accurate GPS position in 2D mode
- More accurate BP reading



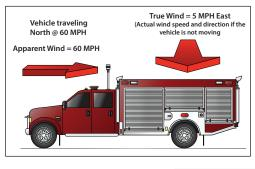
# Achieving Best-in-Class Product Specifications

SPECIFICATIONS	DIMENSIONS	
Wind Speed Range:		
— 0 knots to 78 knots (0 MPH to 90 MPH, 0 m/s to 40 m/s)	WX With Heated Cap	
Wind Speed Resolution:	ø 75 mm (2.96″)	
— 0.1 knot (0.1 MPH, 0.1 m/s)		
Wind Speed Accuracy @ 0°C to 55°C (32°F to 131°F), no precipitation*:		
— Low Wind Speeds:		
0 -10 knots; 1 knot RMS +10% of reading		
(0 MPH to 11.5 MPH; 1.1MPH + 10% of reading)	am (3.5	
(0 m/s to 5 m/s; 0.5 m/s + 10% of reading)		
— High Wind Speeds:	90 mm (3.54")	
10-78 knots; 2 knots RMS or 5%, whichever is greater		
(11.5 MPH to 90 MPH; 2.3 MPH or 5%, whichever is greater)		
(5 m/s to 40 m/s; 1 m/s or 5%, whichever is greater)		
Wind Speed Accuracy in wet conditions**:	▼   □ □   ø 45 mm	
— 5 knots RMS (5.7 MPH RMS, 2.5 m/s RMS)	(1.77″)	
Wind Direction Range: 0° to 360°		
Wind Direction Resolution: 0.1°		
Wind Direction Accuracy @ 0°C to 55°C (32°F to 131°F), no precipitation*:		
— Low Wind Speeds (5° RMS typical):		
4 -10 knots (4.6 MPH to 11.5 MPH, 2 m/s to 5 m/s)	DATA OUTPUT PROTOCOL	
— High Wind Speeds (2° RMS typical):	NMEA 0183 Sentence Structure	
>10 knots ( $>11.5$ MPH, $>5$ m/s)	\$GPDTM GPS Datum Reference	
Wind Direction Accuracy in wet conditions** (8° RMS Typical):	\$GPGGA GPS Fix Data	
> 8 knots (>9.2 MPH, >4 m/s)	\$GPGLL Geographic Position—Latitude and Longitude	
Compass Accuracy:	\$GPGSA GNSS DOP and Active Satellite	
— 1° static heading accuracy; 2° dynamic heading accuracy—220WXH only	\$GPGSV Satellites in View	
Pitch and Roll Range / Accuracy: ±50° / <1°—220WXH	\$GPRMC Recommended Minimum GNSS	
Air Temperature Range***: -40°C to 55°C (-40°F to 131°F)	\$GPVTG COG and SOG	
Air Temperature Resolution: 0.1°C (0.1°F)	\$GPZDA Time and Date	
Air Temperature Accuracy:	\$HCHDG Heading, Deviation, and Variation	
$\pm 1.1^{\circ}$ C ( $\pm 2^{\circ}$ F)* @ >4 knots wind (>4.6 MPH wind) (>2 m/s wind)	\$HCHDTTrue Heading	
Barometric Pressure Range:	\$HCTHS True Heading and Status	
300 mbar to 1100 mbar (24 inHg to 33 inHg, 800 hPa to 1100 hPa)	\$TIROT Rate of Turn \$WIMDA Meteorological Composite	
Barometric Pressure Resolution: 0.1 mbar (0.029 inHg, 0.1 hPa)	\$WIMWD Wind Direction and Speed	
Barometric Pressure Accuracy:	\$WIMWD Wind Direction and Speed	
$\pm 1$ mbar ( $\pm 0.029$ inHg, $\pm 1$ hPa) when altitude correction is available	\$WIMWR	
GPS Position Accuracy:	\$WIMWT True Wind Direction and Speed	
3 m (10') with WAAS/EGNOS (95% of the time)—220WXH	\$YXXDR	
<b>Operating Temperature Range:</b> -25°C to 55°C (-13°F to 131°F)		
Heater Operating Temperature Range: -40°C to 55°C		
Heater cycles on when sensor reaches 1°C		
Supply Voltage: 12 VDC to 24 VDC	PART NUMBERS	
Heater Supply Voltage: 24 VDC		
Supply Current (@ 24 VDC):	<b>120WXH</b> 44-852-1-01, NMEA 0183 (RS422)	
— (<42 mA) <1.0W —120WXH	120WXH: 44-851-1-01, NMEA 0183 (RS232)	
— (<85 mA) <2.0W —220WXH	220WXH: 44-856-1-01, NMEA 0183 (RS422)	
Heater Supply Current (@ 24 VDC):	220WXH: 44-859-1-01, NMEA 0183 (RS232)	
— (2.5 A) <60W		
Weight: 300 grams (0.8 lb)	<sup>1</sup> Relative Humidity (RH) not available on heater models	
Communication Interface: NMEA 0183 (RS422 or RS232)	<sup>2</sup> Cables sold separately	
Mounting Thread Size on Base: Standard 1"-14 UNS (3/4" NPT optional)	<sup>3</sup> Heater requires 24VDC	
Certifications and Standards:		
CE, IPX6, RoHS, IEC61000-4-2, IEC60945		
NS—Root Mean Square Vhen the wind speed is less than 2 m/s (4.6 MPH) and/or air temperature is below 0°C (32°F),		
ind, and temperature readings will be less accurate.		
Wet conditions include moisture, rain, frost, dew, snow, ice and/or sea spray in the wind channel.		

## **Understanding True and Apparent Wind**


Virtually all mechanical and ultrasonic anemometers report apparent wind speed and direction. The Airmar WX Series is unique because it calculates both true and apparent wind speed and direction. These wind readings are the same if the unit is mounted in a fixed location. However, if the WX Series is mounted on a moving vehicle, the apparent wind is the wind you would feel on your hand if you held it out the window while going down the highway. Since the WX Series has a built in GPS and compass, it calculates the true wind based upon the apparent wind, speed of the vehicle, and compass heading.

True wind information is significant for numerous applications on hazardous response vehicles. True wind speed and direction is also mission-critical. When en route to an emergency situation, first responders can use the true wind readings to predict wind conditions at the disaster site before they even arrive, giving vital information for planning operations and staging apparatus.

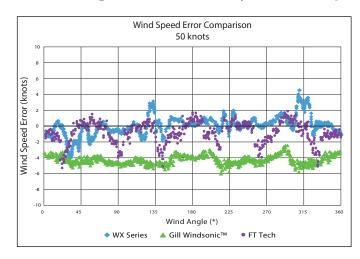


Airmar's WX Series products are the only all-in-one unit to offer true and apparent wind speeds without additional sensors.

Each WeatherStation Instrument is factory calibrated in a wind tunnel at our state-of-the-art facility located in Milford, New Hampshire, USA.



## Performing Above and Beyond Competitive Products on the Market



### Wind Angle Error Comparison 50 knots 0 Wind Angle Error . ... . Wind Angle (°) ▲ Gill Windsonic™ • FT Tech WX Series





Sensing Technology

06/8/16

©2016 Airmar Technology Corporation

WX\_Series\_LAND\_HEATER\_APP\_rC As Airmar constantly improves its products, all specifications are subject to change without notice. All Airmar products are designed to provide high levels of accuracy and reliability, however they should only be used as aids to navigation and not as a replacement for traditional navigation aids and techniques. WeatherStation® and WeatherCaster™ are registered trademarks and trademarks of Airmar Technology Corporation. Other company or product names mentioned in this document may be trademarks or registered trademarks of their respective companies, which are not affiliated with Airmar.